

UPSC - CSE

Civil Services Examinations

Union Public Service Commission

General Studies

Paper 3 – Volume - 4

DISASTER MANAGEMENT AND INTERNAL SECURITY



IAS

G.S. PAPER - 3 VOLUME - 4

DISASTER MANAGEMENT

S.No.	Chapter Name	Page No.
1.	Basics of Disaster	1
	• Crisis	
	Hazard	
	Disaster	
	Vulnerability	
	• Risk	
2.	Disaster Management	7
	Need for Disaster Management	
	Disaster management life-cycle	
	Role of different actors in Disaster Management	
	 Community 	
	o Media	
	 Private Sector 	
	Role of Technology in Disaster Management	
	 Important Technologies in the field of Disaster Management and their 	
	usage	
	 Aerial Robotics - 	
	Modern Cameras	
	Modern Communication	
_	Big Data and Disaster Management	
3.	International Cooperation	18
	World Conference on Disaster Risk Reduction	
	First World Conference on Natural Disasters in Yokohama, Japan, 1994	
	Second World Conference on Disaster Reduction in Kobe, 2005	
	 2015 Third UN World Conference on Disaster Risk Reduction (WCDRR) in Sendai Sendai Framework for Disaster Risk Reduction 2015-2030 	
	United Nations Office for Disaster Risk Reduction (UNDRR / UNISDR)	
	Global Assessment Report on Disaster Risk Reduction (GAR)	
	Global Facility for Disaster Reduction and Recovery (GFDRR)	
	Asian Disaster Reduction Centre (ADRC)	
	Asian Disaster Preparedness Center (ADPC)	
	Regional integrated multihazard early warning system (RIMES)	
	International Training Centre for Operational Oceanography (ITCOocean)	
	Activities under INCOIS	
	SAARC Disaster Management Centre	
	 Sustainable Development Goals (SDGs) with target related to Disaster Risk 	
	Paris Agreement at CoP 21	
	Asian Ministerial Conference on Disaster Risk Reduction	
	Global Platform for Disaster Risk Reduction	
	C.C.C INCIDENT FOR PRODUCT MICH MCCION	

United Nations Office for the Coordination of Humanitarian Affairs (UNOCHA)

- Need for Disaster Management in India
- History of Disaster Management in India
- Institutional framework at National Level
 - o Disaster Management Division, Ministry of Home Affairs:
 - National Executive Committee (NEC)
 - National Disaster Management Authority
 - National Institute of Disaster Management (NIDM)
 - National Disaster Response Force (NDRF)
 - Cabinet Committee on Security (CCS)
 - National Crisis Management Committee (NCMC)
 - National Platform for Disaster Risk Reduction (NPDRR)
 - o National Centre for Medium Range Weather Forecasting (NCMRWF)
- Institutional framework at State Level
 - State Disaster Management Authority
 - State Executive Committee
 - State Disaster Response Force (SDRF)
- District and Local Level Authorities
 - District Disaster Management Authority (DDMA)
 - Local Authorities
- Financial Institutions for Disaster Management
 - National Disaster Response Fund (NDRF)
 - State Disaster Response Fund (SDRF)
 - o Prime Minister's National Relief Fund (PMNRF)
 - National Disaster Response Reserve
 - o PM CARES Fund
- National Policies & Initiatives
 - National Disaster Management Act, 2005
 - National Policy on Disaster Management (NPDM), 2009
 - National Disaster Management Plan (NDMP)
- Disaster Resilient Infrastructure
 - o Structural and nonstructural measures in disaster resilient infrastructure
 - o Aspects in Disaster Resilient Infrastructure
 - Coalition for Disaster Resilient Infrastructure (CDRI)
 - o NDMA Guidelines on Minimum Standards of Relief Infrastructure
- Community-Based Disaster Risk Management (CBDRM) in India
- Disability Inclusive Disaster Risk Reduction
 - United Nations Convention on the Rights of Persons with Disabilities
 - National Disaster Management Guidelines on Disability Inclusive Disaster Risk Reduction
- Disasters and Vulnerability of women
- Disasters and Animals
- National Disaster Plan for Animals

5. Natural Disasters in India

- India: Vulnerability Profile
- Earthquakes
 - Types of Earthquake
 - Measurement of Earthquakes
 - Seismic Zones of the country
 - Impacts of earthquakes
 - Earthquakes Management Cycle

49

- o Government Efforts:
- Current Developments

Landslides

- Landslide vulnerability Zones in India
- o Causes of landslides
- Impact of landslides
- Landslides Management Cycle
- o Government Efforts to Mitigate Landslides

Avalanche

- Types of Avalanches
- Features of avalanches:
- Causes of Avalanche
- o Avalanche Management Cycle
- o Snow and Avalanche Study Establishment (SASE)

Glacial Lake Outburst Flood

- o GLOF Management Cycle
- o NDMA Guidelines on Risk Reduction

Tsunami

- Tsunami prone areas in India
- Causes of tsunami
- o Impacts of Tsunami
- o Actions undertaken to deal with the tsunami
- o Tsunami Management Cycle
- o NDMA Guidelines on the management of Tsunamis
- Current developments

• Meteorological Disasters

- Cyclonic Storms
- Classification of Tropical Cyclones
- Distribution of Cyclones in India
- o How are Cyclones named?
- Cyclone Mitigation as proposed by the UN-HABITAT
- Cyclone Management Cycle
- Government Measures
- Tornadoes
- Thunderstorms
- Blizzards
- o Hailstorms
- Lightning: A Disaster
- Government safety guidelines to reduce the lightning impact
- Flood
- Types of Floods
- Characteristics of flood
- Causes of Floods
- Flood prone areas in India
- o Consequences of floods
- Flood Management Cycle
- Government Efforts
- O Urban Flood:
- o Urban Flood Management Cycle
- Government Efforts
- Drought
- Drought Prone Area Delineation Criteria

0	Gradation of Drought Prone Areas	
0	Key Variables for Monitoring Drought	
0	Drought Declaration by IMD	
0	Types of Drought	
0	Causes of Recurring Drought in India	
0	Impacts of Drought	
0	Drought Management Cycle	
0	Institutions for Drought Monitoring	
0	NDMA Guidelines about Drought Management	
0	Drought Management Manual 2016	
0	Extreme Weather	
0	Wildfires	
0	Types of wildland fires	
0	Forest fire distribution in india	
0	Effective Forest Management	
0	Forest Fire Management Cycle	
0	Government Efforts	
_	Heat Waves	
	Causes of Heat Wave	
0	Impact of Heat Waves	
0	Management Cycle of Heat Waves	
0	NDMA guidelines	
0	Heat-wave Action Plan	
	de Disasters in India 110)
• Che	emical Disaster	
0	State of Chemical Disaster Risk in India	
0	Factors causing Chemical Disasters	
0	Chemical Terrorism	
0	Types of Chemical Agents	
0	Laws to Protect Against Chemical Disasters in India	
0	Important Rules to prevent Chemical Disasters in India	
0	ILO Recommendations	
0	Steps to avoid such disasters	
0	NDMA Guidelines for Chemical Disasters	
0	Precautions to be taken during and after Accidents	
0	General Precautions During Normal Time	
• Nuc	clear Disaster	
0	Institutional Mechanism	
0	Nuclear Emergency Management Cycle	
0	International Atomic Energy Agency (IAEA)	
Biol	logical disasters	
0	Classifications of Biological Disasters	
0	Biowarfare	
0	Bioterrorism	
0	Bioweapon	
0	Biomonitoring	
0	Laws related to Biological Disaster in India	
0	Prevention of Biological Hazards	
0	Institutional Framework	
0	Operational Framework	
0	NDMA Guidelines on Management of Biological Disasters	

6.

	_						
•	η.	2	0	rt I	~	ıst	_
•			_		 	171	`

- o Favourable conditions for locusts attacks
- Control Measures
- Oil Spills
 - o Consequences:
 - Cleanup of Oil Spill:
 - o National Oil Spill Disaster Contingency Plan
- Transport Accidents
 - Road Accidents Disasters:
 - Government Efforts
 - o Supreme Court directions to ensure Road Safety
 - Aviation accidents:
 - o Rail Accidents:
 - Maritime Disaster:
 - o Transportation Disaster Management Cycle
- War & Armed Conflict induced disasters

7. Major Disasters

135

INTERNAL SECURITY

S.No.	Chapter Name	Page No.
1.	Security	139
	National Security	
	 Types of Threats 	
	 Global Challenges to Security 	
	Non-Traditional Security Issues	
	Role of External State and Non-State Actors	
	 Challenges posed by External State Actors 	
	 Challenges posed by Non-State Actors 	
	Internal Security	
	Aspects of Internal Security	
	Factors of Internal Threats	
	 Internal Security Challenges Government Initiatives 	
	 Actors Responsible for Internal Security in India Ministry of Home Affairs (MHA) 	
	 Ministry of Home Affairs (MHA) Assam Rifles (AF) 	
	Border Security Force (BSF)	
	 Central Industrial Security Force (CISF) 	
	Central Reserve Police Force (CRPF)	
	 Indo Tibetan Border Police (ITBP) 	
	National Security Guard (NSG)	
	Sashastra Seema Bal (SSB)	
	 National Investigating Agency (NIA) 	
2.	Indian Borders and their Management	149
	Geographical extent of India	
	Features of Indian Borders	
	Major Borders of India	
	 India-Pakistan Border 	
	 India China Border 	
	 India-Nepal Border 	
	 India-Bangladesh Border 	
	 India-Myanmar Border 	
	 India-Bhutan Border 	
	Border Management	
	 Issues Related to Border Management 	
	 Role of Technology in Border Management 	
	 Technology Deployment Challenges in Border Areas 	
	Future Aspects	
	Border Infrastructure	
	Need for Border Infrastructure	
	Limitation in Development of Border Infrastructure	
	Government Initiatives Render Area Dayslands and Draggeries (RADD)	
	Border Area Development Programme (BADP) Companying of PADP	
	Components of BADP Policing Power to Control Armod Police Forces (CARES)	
	 Policing Power to Central Armed Police Forces (CAPFs) 	

3.	Coastal and Maritime Security	163
	Coastal Security	
	 Significance of COastal Security for India 	
	 Evolution of COastal Security Architecture 	
	 Issues in Existing Architecture 	
	 Ways to fill Gaps in Existing Architecture 	
	Maritime Security	
	 Elements of Maritime Security 	
	 Need for Maritime Security 	
	 Importance of Maritime Security 	
	 Agencies and Institutions of Maritime Security 	
4.	Terrorism	168
	Types of Terrorism	
	 Ideology Oriented Terrorism 	
	 Ethno-Nationalist Terrorism 	
	 Religious Terrorism 	
	 Narco-Terrorism 	
	 Environmental Terrorism 	
	 External State-Sponsored Terrorism 	
	 By Non-State Actors 	
	Causes of Terrorism	
	Terrorism in India	
	 Major Terror Attacks in India 	
	 India's Strategy to Counter-Terrorism 	
	 India's Counter-Terrorism Measures 	
	Terror Financing	
	o Sources	
	 Government's steps to curb Terror Financing 	
	 Government Initiatives to Curb Terrorism 	
	 Legislative Measures 	
	Indian Penal Code of 1860	
	 Terrorist and Disruptive Activities (Prevention) Act (TADA) 	
	 Prevention of Terrorism Act (POTA) 	
	 Unlawful Activities (Prevention) Act (UAPA) 	
	 National Investigation Agency (NIA) (Amendment) Act, 2019 	
	Institutional Initiatives	
	 Anti-Terrorism Squad National Intelligence Grid (NATGRID) 	
	National Intelligence Grid (NATGRID)Counter Insurgency and Anti-Terrorist Guard Schools	
	D: T :	
5.	Bio-Terrorism Left-wing Extremism	178
J.	Naxalbari Movement	170
	Evolution of LWE	
	Role of State and Non-State Actors Current Situation	
	Current Situation Strategy of Nevelite Mayament	
	Strategy of Naxalite Movement Requirement of Navale	
	Recruitment of Naxals Front Organizations and Urban Presence	
	Front Organisations and Urban Presence Page 19 19 19 19 19 19 19 19 19 19 19 19 19	
	Reasons for Left WIng Extremism	
	Impact of LWE Covernment Initiatives	
	Government Initiatives	

	 Issues in Handling LWE 	
	Reasons for Extremism in Eastern India	
	Reasons for Extremism in North East India	
	Reasons for Extremism in South India	
	Solution for Tackling Extremism	
6.	Insurgency in North East	185
	Categories of Conflicts	
	 Root Cause of Insurgency 	
	Historical Background of Northeast	
	Significance of Maintaining Peace in North East	
	Formation of Rebel Groups	
	 Demands of various Extremist Outfits 	
	 Armed Forces (Special Powers) Act (AFSPA), 1958 	
	Peace Accords	
	 Nine Point Agreement (1947) 	
	 Sixteen Point Agreement (1960) 	
	Shillong Accord (1975)	
	Assam Accord (1985)	
	 Naga Peace Accord (2015) 	
	Role of Neighbours	
	Government Initiatives	
	 Constitutional Provisions 	
	 Ministry of Development of North Eastern Region (DoNER) 	
	Inner Line Permit (ILP)	
7.	Insurgency in J&K	193
	History of Kashmir	
	 Kashmir on the Eve of Independence 	
	 Main Divison of State 	
	Accession of Jammu and Kashmir	
	 State Assembly of Jammu and Kashmir 	
	o Article 370	
	Proxy war and Kashmir	
	 Adaptation of irregular warfare by ISI 	
	Mechanism used for Proxy War in J&K	
	Kashmir and Human Rights	
	• Issues in the News	
•	Government Initiatives	407
8.	Organised Crime	197
	Activities under Organised Crimes	
	Factors Responsible	
	• Causes	
	Types of Organised Crimes	
	• Challenges	
	Linkages between Organised Crime and Terrorism	
_	Government Initiatives	
9.	Radicalisation	202
	Factors Behind Radicalisation Factors of Badicalisation Factors and Badicalisation Factors of Badicalisation Factors and Badicalisation Factors and Badicalisation Factors of Badicalisation Factors o	
	Forms of Radicalism	
	Steps to Tackle Radicalism	
	Recent Developments	

	a Digital Dadicalization	
10.	Digital Radicalisation Communalism and Communal Violence	205
10.	Nature of the Problem	203
	Constitutional and Legal Provisions	
	5	
	 Factors Causing Communal Violence Measures to Deal with Communal Violence 	
	Preventive Measures	
	 Measures when an Outbreak of Violence is anticipated 	
	 Measures during Violence 	
	Post Violence Meausres	
	Major Communal Violence Incidents in India	
	Impact of Communal Violence	
	Government's Initiatives	
11.	Regionalism in India	212
	History of Regional Movements in India	
	Types of Regional Movements	
	Secessionism	
	 Inter-State Dispute 	
	o Parochialism	
	 Regionalism 	
	Reasons behind Growth of Regionalism	
	Impact of Regionalism	
	Regionalism Threat to National Unity and Integrity	
	Regionalism vs. Nationalism	
	Suggestions to Tackle Regionalism	
12.	Cyber Security	215
	Key Terms	
	Importance of Cyberspace	
	Cybersecurity in India	
	Types of Cyber Attacks	
	 Components of Cyber Security 	
	Need for Cybersecurity	
	Critical Information Infrastructure (CII)	
	Cyber Terrorism	
	 Government's Initiatives to Strengthen India's Cybersecurity 	
	 Institutional Measures 	
	 Legislative Measures 	
	Information Technology Act, 2000	
	 National Cyber Policy, 2013 	
	 National Cyber Security Strategy, 2020 	
	International Initiatives for Cyber Security	
	Internet Governance Forum (IGF)	
	 Internet Corporation for Assigned Names and Numbers (ICANN) 	
	International Telecommunication Union (ITU) Rudanest Convention on Cubercrime	
	 Budapest Convention on Cybercrime Ground Zero Summit 	
	Challenges to Cybersecurity in IndiaData Protection	
	India's Initiatives	
	 Information Technology Act, 2000 	
	o information reclinology Act, 2000	

o Personal Data Protection Bill, 2019

	 Information Technology (Guidelines for Intermediaries and Digital Media Ethics Code) Rules, 2021 5G and Cyber Security Artificial Intelligence and Cyber Security 	
13.	Media and Social Media in Internal Security	226
10.	Role of Media in India	
	 Principles to be followed by the Media 	
	 Media asThreat to Internal Security 	
	Social Media	
	 Types of Social Media 	
	 Characteristics of Social Media 	
	 Dimensions of Social Media 	
	 Impact of Social Media on National Security 	
	 Threats by Social Media to Internal Security 	
	 Other Issues Using Social Media 	
	Recent Internal Security Crisis due to Media/Social Media	
	Government initiatives	
14.	Money Laundering	231
	Forms of Money Laundering	
	 Techniques used in Money Laundering 	
	Hawala and Money Laundering	
	Impacts of Money Laundering	
	Government Initiatives	
	 Prevention of Money Laundering Act, 2002 	
	 Criminial Law Amendment Ordinance (XXXVIII of 1994) 	
	 Smugglers and Foreign Exchange Manipulators (Forfeiture of Property) 	
	Act, 1976	
	Financial Intelligence Unit	
	 Enforcement Directorate 	
	Global Initiatives	
	Financial Task Force Financial Task Force	
	 International Monetary Fund Vienna Convention 	
	 1990 Council of Europe Convention International Organization of Securities Commissions (IOSCO) 	
	 International Organization of Securities Commissions (IOSCO) United Nations Office on Drugs and Crime 	
15.	Police Reforms	235
13.	Organizational Structure	233
	Evolution of Police	
	Functions of Police	
	Issues faced by Police	
	Issues in Existing Police Functioning	
	Police Reforms	
	Core Principle of Police Reforms	
	 Various Committees Established for Police Reforms 	
	Government Initiatives	

Dear Aspirant,

Thank you for making the right decision by choosing ToppersNotes.

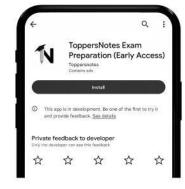
To use the QR codes in the book, Please follow the below steps:-



To install the app, scan the QR code with your mobile phone camera or Google Lens



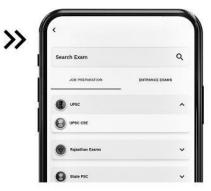
ToppersNotes Exam Prepration app



Download the app from Google play store



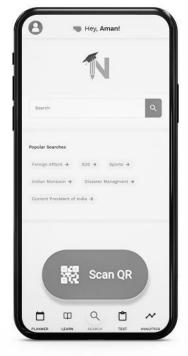
To Login **enter your phone number**



Choose your exam



Click on search Button



Click on Scan QR



Choose the **QR from book**



write us at hello@toppersnotes.com or whatsapp on © 7665641122.

TCHAPTER

Basics of Disaster



Crisis

- An unstable or crucial time or state of affairs in which a decisive change is impending; especially, one with the distinct possibility of a highly undesirable outcome.
- May be defined as "an emergency situation arising out of natural or human activity which poses a
 threat to human life and property or leads to large scale disruption of normal life".
- # Crisis can be classified as follows:
- (i) By acts of nature-
 - Climatic events: cyclones and storms (associated sea erosion), floods and drought
 - Geological events: earthquakes, tsunamis, landslides and avalanches
- (ii) By environmental degradation and disturbance of the ecological balance
- (iii) **By accidents** which can be further classified into: industrial and nuclear mishaps and fire related accidents;
- (iv) By biological activities: public health crises, epidemics etc;
- (v) **By hostile elements:** war, terrorism, extremism, insurgency etc;
- (vi) By disruption/failure of major infrastructure facilities including communication systems, largescale strikes etc; and
- (vii) By large crowds getting out of control.

Hazard

- A dangerous condition or event that threatens or has the potential for causing injury to life or damage to property or the environment
- A potential source of harm.
- Substances, events, or circumstances can constitute hazards when their nature would allow them, even just theoretically, to cause damage to health, life, property, or any other interest of value.

Disaster

The United Nations Office for Disaster Risk Reduction (UNISDR) defines disaster as:

- "A serious disruption of the functioning of a community or a society involving widespread human, material, economic or environmental losses and impacts, which exceeds the ability of the affected community or society to cope using its own resources."
- The UNISDR definition provides three important components of a disaster:
 - Firstly, there should be serious disruption or abnormality in life of people;
 - Secondly, the community cannot deal with the consequences on its own and;
 - Lastly, the consequences of the event must be faced by a 'community', i.e., a group of people.



The **Disaster Management Act of India** defines disaster as, "A catastrophe, mishap, calamity or grave occurrence in any area arising from natural or man-made causes or by accident or negligence, which results in substantial loss of life or human suffering or damage to and destruction of property or damage to, or degradation of environment and is of such a nature or magnitude as to be beyond the coping capacity of the community of the affected area.

Thus, a disaster is the result of the combination of hazard, vulnerability and insufficient capacity to reduce the potential chances of risk.

Difference between Disaster and Hazard:

	Disaster	Hazard	
Definition Disaster is an event that occurs suddenly/ unexpectedly in most cases and disrupts the normal course of life in affected areas. It results in loss or damage to life, property or environment. This loss is beyond the coping capacity of the local affected population/society. And therefore requires external help.		causing injury/ loss of life or damage to property/environment.	
Occurrence	in overpopulated areas	places with less population	
Severity	Critical consequences and more catastrophic	Severity of a hazard is low compared to a disaster- less critical consequences.	
Avoidance	Can be prevented	May be inevitable	
Similarities Both occur unexpectedly with little or no warning, produce negative effects, require immediate response.			

Classification of Disasters

- As per origin Natural and man-made disasters
- As per impacts Minor or Major
- Natural disasters -
 - sudden ecological disruptions or threats
 - exceed the adjustment capacity of the affected community and require external assistance.
 - Natural disasters can be broadly classified into categories including -
 - **geophysical** earthquakes and volcanic eruptions;
 - hydrological floods;
 - meteorological hurricanes;
 - climatological heat and cold waves and droughts; and
 - biological epidemics.



- Man-made disasters can include hazardous material spills, fires, groundwater contamination, transportation accidents, structure failures, mining accidents, explosions and acts of terrorism.
- Hazards are also distinguished on the basis of timing:
 - Slow Onset Disasters:
 - develop over a long period of time.
 - can be predicted by early warning systems.
 - Examples Climate change, global warming, droughts, desertification, Soil degradation, etc.
 - Rapid Onset Disasters:
 - appear suddenly without early warnings.
 - Examples fires, flash floods, cloudburst, volcanic eruptions, earthquakes, etc.

Vulnerability

- Means the inability (of a system or a unit) to withstand the effects of a hostile environment.
- It signifies the extent of exposure of the people to suffer damage due to hazards.
- According to UNISDR Vulnerability is "a set of prevailing or consequential conditions arising from various physical, social, economic and environmental factors, which increase the susceptibility of a community to the impact of hazards".

Vulnerability = (Exposure) + (Resistance) + (Resilience)

Where, Exposure: at risk property and population;

Resistance: Measures taken to prevent, avoid or reduce loss;

Resilience: Ability to recover prior state or achieve desired post-disaster state.

- Factors Responsible for Increased Vulnerability
 - O Natural Factors: Geo-Climatic Conditions, Topographic features
 - Human-Induced Factors: Population growth, urbanization, industrialization, non scientific development practices

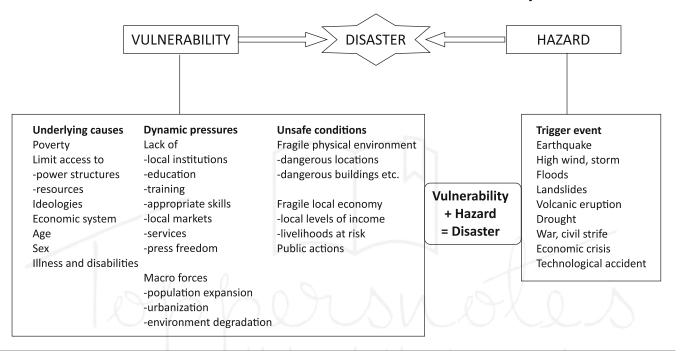
Types of Vulnerability:

	Physical Vulnerability	Social Vulnerability	Economic Vulnerability	Environmental Vulnerability
Meaning	Potential impact on the Physical Environment	Potential impact on society especially vulnerable sections	Potential impact on economic assets and processes	Potential impact on biosphere
Direct Losses	Infrastructural damage	 Fatalities and injuries Loss of Employment Homelessness Women, children, elderly and specially abled persons at higher risk 	 Interrupted economic activities Loss of productive human capital Economic burden of response and relief 	 Sedimentation and Pollution Destruction of ecological zones



Losses damage	ucture in disability ence of Low social cohesion	 Increased inflation, unemployment and poverty Lower investments Reduced Service sector activities Burdened Insurance sector 	• Loss of Biodiversity
----------------------	--	--	------------------------

A Disaster occurs when hazards and vulnerability meet



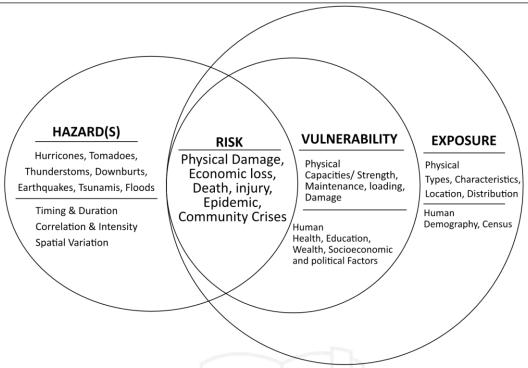
Risk

Risk is a "measure of the expected losses due to a hazard event occurring in a given area over a specific time period. Risk is a function of the probability of a particular hazardous event and the losses each would cause."

The terms "hazard" and "risk" are often used interchangeably. However, in terms of risk assessment, these are two very distinct terms.

- A hazard is an agent that can cause harm or damage to humans, property, or the environment.
- Risk is the probability that exposure to a hazard will lead to a negative consequence, or more simply, a hazard poses no risk if there is no exposure to that hazard.





Risk = Hazard * Vulnerability * Capacity to Cope

- The risk of a disaster increases when as the frequency or severity of hazards increases, people's vulnerability increases, and people's capacity to cope decreases.
- Here Capacity to cope means ability of people, organizations and systems, to use available skills and resources, to manage adverse conditions, risk or disasters.

Global Climate Risk Index, 2021

- Released annually by Germanwatch
- Analyses the extent of impacts of weather-related loss events (storms, floods, heat waves etc.).
- Quantitative Analysis in terms of fatalities and impact of extreme weather events
- Aims at contextualising ongoing climate policy debates, especially the International climate negotiations
- Four Indicators: Death toll, deaths per 100000 inhabitants, absolute losses in PPP and losses per GDP unit

Highlights of the Report:

- Most Affected Countries in 2019: Mozambique, Zimbabwe and the Bahamas
- Most affected countries between 2000 and 2019: Puerto Rico, Myanmar and Haiti
- Loss between 2000 and 2019: 11000 extreme weather events occurred across globe; 475000 people lost their lives and economic loss: around US\$2.56 trillion (in purchasing power parties)
- **Storms and cyclones** were one of the major causes of damages in 2019. Of the ten most affected countries, six were hit by tropical cyclones
- Climate change and extreme weather events cause the most distress to the countries which are still developing and have a lower coping capacity. Eight out of the ten most affected belong to the low to lower-middle-income category



India's Status on the Report:

- India ranked 7th with a CRI score of 16.67.
- In 2019, the **extended period of monsoon** resulted into floods leading to death: 1800 people across 14 states; migration: 1.8 million people; economic loss: US\$10 billion
- **Eight tropical cyclones** hit the country in 2019; **worst:** "Cyclone Fani" which affected 28 million people, economic losses of US\$8.1 billion

Global Risk Report, 2021

- Released by World Economic Forum (WEF)
- Aim: To highlight the risks and consequences of widening inequalities and increasing societal fragmentation, due to the COVID-19 pandemic, in 2021 and over the next decade.

Key Highlights of the Report:

- Impact of Covid-19: huge immediate human and economic cost; increasing global poverty and inequality; reduced social cohesion and global cooperation
- Climate concerns: The report has described these threats as an existential threat to humanity.
- Widening digital gaps:

Top Risks by likelihood

- 1. Extreme weather
- 2. Climate action failure
- 3. Human environmental diagram
- 4. Infectious disease
- 5. Biodiversity loss
- 6. Digital power concentration
- 7. Digital inequality
- 8. Interstate relations fracture
- 9. Cybersecurity failure
- 10. Livelihood crises

Top Risks

by impact

- 1. Infectious disease
- 2. Climate action failure
- 3. Weapons of mass destruction
- 4. Biodiversity loss
- 5. Natural resource crises
- 6. Human environmental damage
- 7. Livelihood crises
- 8. Extreme weather
- 9. Debt Crises
- 10. IT infrastructure breakdown

Accelerated Digitalization has resulted in widening the digital gap between individuals and across countries and aggravating existing inequalities, polarization, and regulatory uncertainties.

• Intensifying pressures on businesses: Businesses under increasing pressures from inward-looking national agendas, greater market concentration, and popular scrutiny and volatility.

Recommendations:

- Formulating analytical frameworks that take a holistic and systems-based view of risk impacts.
- **Investing in high-profile risk champions** to encourage national leadership and international cooperation.
- Improving risk communications and combating misinformation.
- Exploring new forms of public-private partnership on risk preparedness.

2 CHAPTER

Disaster Management



Disaster Management

is defined as an integrated process of planning, organizing, coordinating, and implementing measures that are necessary for-



- 1. Preventing occurrence of any disaster
- 2. Reducing the risk of any disaster or its consequences
- 3. Readiness to face any disaster
- 4. Promptness while dealing with a disaster
- 5. Assessing the severity of any disaster
- 6. Rescue and relief measures adopted
- 7. Rehabilitation and Reconstruction of affected population and infrastructure

Need for Disaster Management

- As per the Institute for Economics and Peace between 1900 and 2019 the **number of disasters** increased from 39 incidents in 1960 to 396 in 2019.
- Cost of addressing damage caused by natural disasters has risen from US\$50 billion per year in the 1980s to US\$ 200 billion per year in the last decade.
- As per **World Meteorological Organization (WMO)** weather, climate or water hazards have occurred every day on average over the past 50 years **killing 115 people and causing US\$ 202 million in losses daily**.
- **Poor bear the brunt:** According to the **World Bank's** <u>Disaster risk management report</u>, more than 95% of all deaths caused by hazards and losses due to natural hazards are 20 times greater (as a percentage of GDP) in developing countries than in industrialized countries.

Disaster Management Life-Cycle

The comprehensive approach to disaster management comprises prevention, preparedness, mitigation, response and recovery to ensure a balance between the reduction of risk and the enhancement of community resilience, while ensuring effective response and recovery capabilities.

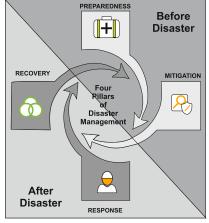


Figure: Disaster Management Cycle



	Prevention	Preparedness	Mitigation	Response	Recovery
Objective	 Ensure that human action or natural phenomena do not result in disaster or emergency Reduce -avert- avoid the risk by getting rid of the hazard or vulnerability 	mobilization of personnel, funds, equipments, and supplies within a safe environment for effective relief	Ensure long term measures for reducing or eliminating risk of a disaster.	• Set of activities implemented after the impact of a disaster in order to assess the needs, reduce the suffering, limit the spread and the consequences of the disaster, open the way to rehabilitation.	 Restore and improve, where appropriate, facilities, livelihoods and living conditions of disaster affected communities to pre-disaster levels.
Activities	 Hazard Identification Vulnerability Assessment Capacity building of community and implementing agencies Early Warning (EW) that reach and are accessible to all Public awareness Frame inclusive disaster risk management act and policy 	 Prepare database related to basic common services Ensure effective Contingency Planning including inter alia, availability of food reserve, emergency reserve fund, seed reserve, health facilities, warning systems, logistical infrastructure, relief manual, and shelves of projects. 	 based on past experiences and knowledge Mobilization of the community along with other actors like NGOs, civil society, government organizations, etc 	·	 Relief: Damage and loss assessment; Integration of needs of vulnerable sections into recovery; Restore health and other social services Reconstruction of destroyed and damaged housing; restoration of infrastructure, water, sanitation and communication Rehabilitation: Livelihoods recovery by ensuring access to income generating programmes and employment schemes; Facilitate the recovery of property and other important documents.



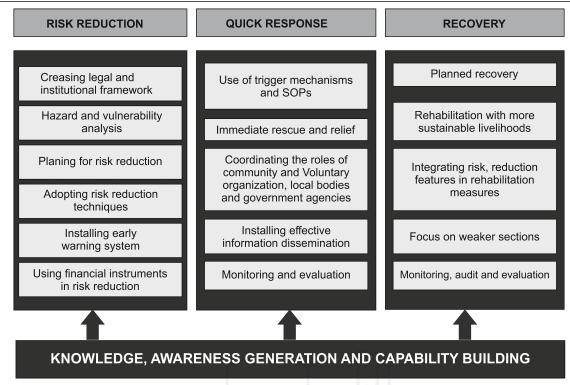


Figure : Elements of Crisis Management

Role of different actors in Disaster Management

Community

- An approach to building the capacity of communities to assess their vulnerability to hazards and develop strategies and resources necessary to prevent and/or mitigate the impact of identified hazards as well as respond, rehabilitate, and reconstruct following its onset.
- a bottom-up approach
- Empowers the community to be proactive in disaster management and develop strategies
- The **Great Hanshin Awaji Earthquake of 1995** hit the city of Kobe and other parts of Hyogo prefecture in **Japan** causing serious loss of life and property. **85 percent of the people were rescued** by the community efforts.
- **Elements of community involvement**: partnership, participation, empowerment and ownership by the local people
- Community can
 - O Raise public awareness about disasters.
 - o Coordinate disaster management and development activities.
 - o Community capacity building at the social, economic and environmental levels.
 - Educating people on how to mitigate the consequences of disasters during relief, recovery and reduction preventive strategies periods.
 - **Providing psychological support** e.g. counseling for disaster survivors.
 - Tracking people down for family reunions after disasters.
 - Utilizing interpersonal communication for disseminating warning signals.
 - Familiar with the local logistics, resource and coordination plans.
 - Promoting the needs of marginalized citizens who are displaced or who have returned but are living in substandard conditions.



World Disaster Report 2004

Had 'Building Community Resilience' as its central theme.

Recommendations:

- Systematic assessment is badly needed to enable people to cope with, recover from and adapt to risks and adversities at household and community level
- **Strengthening social capital** should be the primary objective in relief, recovery or risk reduction; rather than a byproduct.
- **People-centred approaches** to development
- New **institutional strategies and cross-sectoral coalitions** to boost the resilience of local livelihoods in the face of multi-dimensional risks.
- Good governance is essential for communities to thrive.

Steps involved in CBDRM

- Community Preparedness- involvement of the community with their traditional coping mechanisms to reduce their vulnerabilities with available resources which lead to multi-pronged development interventions and to a self-reliant disaster-proof community. Following steps can be undertaken-
 - Community-Based Disaster Preparedness Plans (CBDP) can be prepared where the community decides activities to prevent socio-economic losses during a disaster.
 - Deliberation of responsibilities amongst the members of the community on receiving a warning.
 - Proper training would be provided.
 - A well acquainted community for preventive and preparedness measures will substantially reduce the damage caused by disasters.
- 2. Community Empowerment- Community capacity building where goals and strategies, resources are decided and monitored by the community itself. Community empowerment demands their participation in risk assessment, mitigation planning, capacity building, participation in implementation, and development of a system for monitoring the disaster risk.
- **3. Time and resource budgeting- Resource Inventory needs** to be prepared to analyze the local resources available within the community. **A well-framed timeline** needs to adhere to achieving the desired results.
- 4. Convergence- Convergence of Government schemes and programs implemented at the national and state level empower communities. Standard forums of convergence need to be formally created and must have common points like community mobilization and awareness generation and must devise locally and culturally appropriate participation methodologies.
- 5. Gender-sensitive CBDRM- Societies where the socioeconomic status of women is low, natural disasters kill more women than men and also at a younger age than men. The reason for this lies in the fact that women, in general, have unequal access to opportunities and unequal exposure to risks, making them more vulnerable to natural disasters. Several steps can be undertaken in this regard-
 - Gender-inclusive elements need to be included such as gender-inclusive risk assessment and vulnerability and/or capacity analysis and targets for women's involvement in developing risk and hazard maps.
 - Ensure 40% of women's participation in local disaster risk management committees
 - Support skill-building on coping strategies that would facilitate women and girls in disaster settings.
 - A **gender-sensitive early warning system** using communication channels that are easily understood, used, and accessible to both men and women.
 - Regular preparedness drills involving both women and men are to be conducted.



- Ensuring that women and girls have relevant documents like identity cards and bank accounts to access disaster response support.
- Support women's organizations to organize microinsurance policies to allow community women to protect their tools and sources of livelihood.
- **6.** Inclusive approach- The special needs of physically and mentally challenged and socially disadvantaged groups need focused attention particularly in the aftermath of a disaster situation.

Media

Pre-disaster

- Can influence the government to prioritize Disaster Risk Issues.
- It can **help disaster mitigation experts** create early warning systems. Emergency alerts using TV, radio, cable services across the country can be very effective.
- To educate the community in recognising symptoms and reporting them early if found.
- **Ensuring cooperation** of the community in risk reduction by forewarning the people about the consequences of their dangerous actions and operations.

During disaster

- Broadcast real-time information both for affected areas and interested people;
- Receive real-time data from affected areas;
- **Mobilize and coordinate** immediate relief efforts; **assist the authorities**, voluntary organizations and volunteers **in reaching the affected** with assistance and relief.
 - O During the **Hudhud cyclone** that struck Visakhapatnam, PWD officials created a **WhatsApp group** that **acted as the main tool of communication** for sharing information.
- Cautioning the affected or to be affected people about the Dos and Don'ts, of scotching rumours and preventing panic and confusion.
 - For example, many individuals and organizations used Twitter in 2015 to convey critical information (helpline phone numbers, train timetables, relief counts, weather forecasts, and so on) regarding the Chennai floods.
- **Identifying the needy spots** and focusing attention on them, giving details on impassable roads and downed utility lines.
- Communicating the information in advance to take the necessary steps to minimize the losses of lives and property.
- It provides the outside world with a glimpse of what that affected community is dealing with.

Post-disaster

Collection of material resources and the enlisting of man-power by appealing to the people to come forward to render help.

- Optimize recovery activities.
- Ensure effective and targeted delivery of aids, identification, fundraising, etc.
- Helping the affected in **establishing contacts** with their closed ones
- Keeping a watch and report on some anti-social elements who try to take advantage of such situations



Negative Effects of Media

- The media may exaggerate some elements of the disaster and create unnecessary panic.
- Biased coverage for the purposes of sensationalism by choosing to capture only small incidents of devastation leads to misreporting.
- Can create tremendous "congestion" in the affected area.
- Live coverage of critical operations can **disrupt the counter-terrorism strategy** of the forces, as was observed in Mumbai 26/11 attacks.

Private Sector

- Intersectoral collaboration is part of the Sendai framework for Disaster Risk Reduction 2015–2030
- Framework advocates that the government's responsibility to assume the leadership, regulation and coordination role while the public and private sectors and civil society should collaborate and create opportunities for collaboration, and integrate disaster risks into businesses' management practices
- Businesses may help in **creating value in innovative social investments** in the community.
- Public-private partnership increases the effectiveness and efficiency of disaster management.
- Provide immunity to governments against the financial shocks due to disasters
- **Ensure Good Governance** by improved observance and transparency, better results with emphasis on planning and accountability during crisis.

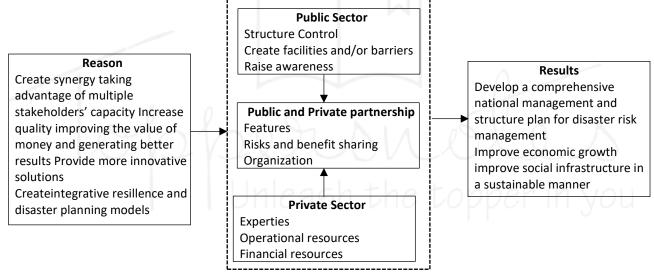


Figure: Public-Private Partnership in Disaster Management

Challenges in PPP in Disaster Management

Challenges	Solutions
Lack of mutla	To specify the necessities as soon as participation channels are prede-fined so that
understanding	expectations are met when and where needed.
Lack of transparency	To agree on communication strategies to avoid conficting messages that may
and responsibility	compromise the partnership validity.
Commitment level	To develop engagement rules that define needs in advance and that can be fulfilled by the
	alliance, together with protocols and guidelines to reach agreement on service level and
	clarify expectations of different levels and stages.
Role and	To determine areaas to improve skills and allow each party to focus on areasa where
Responsibilities	they can best contribute.
Relations	To develop partnership in non-emergency period. Building relationship and getting
management	to know each other requires significant investment from both sides.



Role of Technology in Disaster Management

Disaster management requires innovative thinking and fundamental changes like adoption of new technologies, methods, procedures, etc. for better prediction of such hazards. For example, "SATARK" (System for Assessing, Tracking, and Alerting Disaster Risk Information based on Dynamic Risk Knowledge), TNSMART, Early Warning Dissemination System, etc.

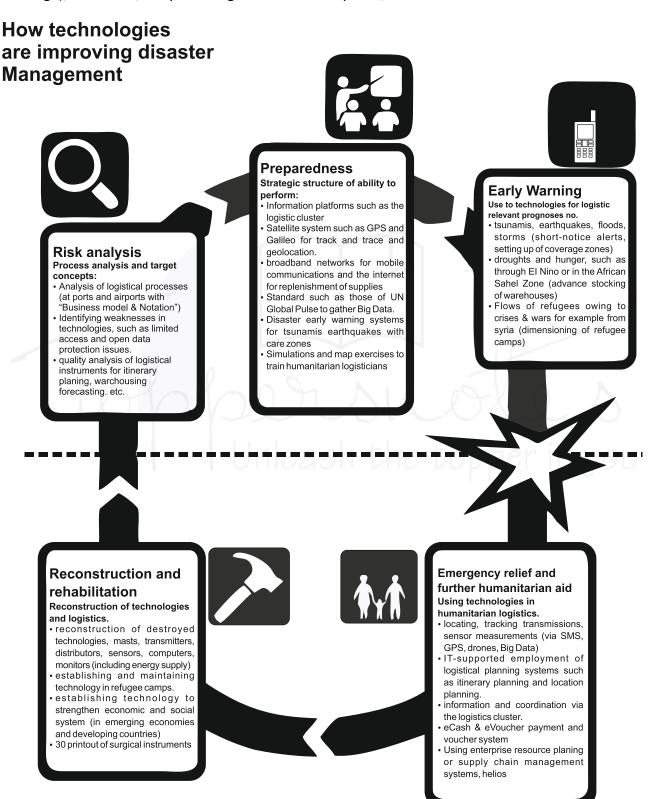


Figure: World Risk Report 2016 Report



Important Technologies in the field of Disaster Management and their usage

Aerial Robotics

- Helps organizations **effective mapping**, analyze damage in real-time, and ensure faster, cheaper and efficient delivery of services even to inaccessible places
- With infrared cameras and advanced listening systems help in rescue missions
- Provide access to locations that would otherwise be inaccessible.
- For example, **Drones** were used to find missing individuals and monitor the terrain during the **Uttarakhand floods of 2013**, providing authorities with vital updated information.
- potential to change humanitarian relief.

Modern Cameras

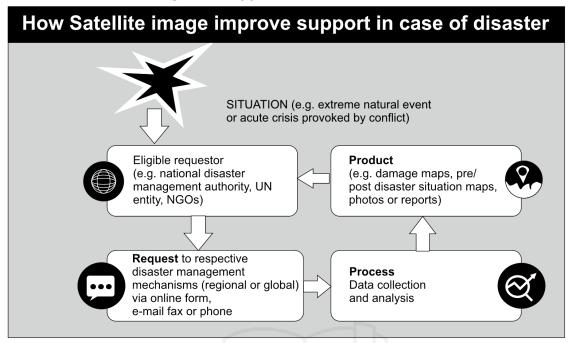
- High-definition cameras can help in real time monitoring of natural disasters
- Can provide a moving alternate to satellite imagery
- **UAVs** mounted with cameras can be directed flexibly with a high spatial and temporal resolution.
- Rapid-deployment cameras can quickly track changing weather systems.
- High resolution camera helps in mapping the terrain crucial for efficient disaster relief efforts
- Cameras placed at a strategic point enable professionals to find potential danger points before they become a serious problem during the rescue efforts.
- Infrared and night vision enabled cameras help on locating victims
- Deploying cameras enables responders to find the easiest and safest path to victims
- Gives clearer and more focused views which makes the rescue teams well verse with location before they move in.
- Data and images can be collected from areas that are otherwise inaccessible, allowing for greater information flow throughout the relief center crucial for rescue efforts.
- Monitor relief efforts and allow timely action whenever required.
- Help in Efficient Planning

Modern Communication

- **Geographic Information System (GIS):** Help planners with **quality assessments** and direct development activities, selection of mitigation measures and implementation of disaster preparedness and response plans.
- Remote sensing: Aid in the identification of hazardous locations, the real-time monitoring of the planet's changes, and the early detection of numerous imminent disasters.
- Satellite communication: Provides an effective communication channel in all weather and situations thus, ensures efficient management and mitigation



Satellites for Disaster Management Applications



A. International Efforts

- International Charter "Space and Major Disasters" is a venture between 17 space agencies to provide free satellite data to those affected by disasters
- UN-SPIDER facilitates the use of space-based technologies for disaster management and emergency response.
- UNITAR/UNOSAT (Geneva) provide United Nations funds, satellite analysis, training and capacity building
- Sentinel Asia is a regional collaboration for satellite based emergency response in Asia Pacific.
- Currently, the U.S. is putting up its third-generation advanced fleet of Tracking & Data Relay Satellites (TDRS).
- Russia has its Satellite Data Relay Network.
- Europe is building its own European Data Relay System.
- China is into its second generation Tianlian II series.
- Canada has Satellite RADARSAT-2 and RADARSAT Constellation Mission in place for efficient disaster management

B. South Asia Satellite (SAS or GSAT-9)

- A geosynchronous communications and meteorology satellite launched by India in 2017
- **Application:** reliable weather forecasting, efficient natural resource mapping, capacity building by providing e-governance, telemedicine, e-education and e-banking services, better connectivity and communication, disaster information transfer between member countries.

C. Indian Efforts: Gagan Enabled Mariner's Instrument for Navigation and Information (GEMINI) device

- Launched by: Union Minister of Earth Sciences
- Salient Features:
 - A portable receiver linked to ISRO satellites
 - Can send signals up to 300 nautical miles