

For All Competitive Exams



Table of Content

S No.	Chapter Title	Page No.
1	Jammu & Kashmir Basic Information	1
2	History of Jammu	15
3	History of Kashmir	23
4	History of Ladakh	34
5	Formation of the State Jammu and Kashmir	40
6	Physiography	47
7	Demographic Profile	55
8	Drainage System and Irrigation	60
9	Minerals	71
10	Forest Resources and Wildlife	72
11	Agriculture	77
12	Energy Resources	79
13	Industries	83
14	Transport	84
15	Tourism	86
16	Constitutional Formation	103
17	Executive	113
18	Legislature	123
19	Judiciary	129
20	Panchayati Raj	134
21	Language and Literature	145
22	Culture, Art, Craft, and Cuisine	150
23	Books & Authors	153

Table of Content

S No.	Chapter Title	Page No.
24	Some Eminent Personalities of J&K and Ladakh	154
25	J & K Budget 2025-26	156
26	Economic Survey 2024–25	166

1 CHAPTER

Jammu & Kashmir Basic Information

Jammu & Kashmir Basic Information

The Union Territory of Jammu and Kashmir came into existence on 31-10-2019 in terms of Jammu and Kashmir Reorganisation Act 2019. The Union Territory of Jammu & Kashmir has been carved out of the Erstwhile state of Jammu and Kashmir that came into being as a single political and geographical entity following the Treaty of Amritsar between the British Government and Mahahraja Gulab Singh signed on March 16, 1846. The Treaty handed over the control of Kashmir to the Dogra rulers of Jammu who were already controlling the Ladakh region. Thus, the new region comprising three distinct regions of Jammu, Kashmir and Ladakh was formed with Maharaja Gulab Singh as its founder ruler. The UT is bounded by Ladakh in the East and North and Pakistan in the West. The Southern boundry is contiguous with Himachal Pradesh and Gurdaspur District of Punjab. It's thre principal rivers are, the Jhelum, the Chenab and the Ravi. The J&K with its summer and winter capitals at Srinagar and Jammu, respectively, consists of 20 districts, 10 in Kashmir Valley and 10 in Jammu Division. It has three geographical zones of (i) Sub-mountain and semimountain plain known as kandi or dry belt, (ii) the Shivalik ranges, (iii) the high mountain zone constituting the Kashmir valley, Pir Panchal range and its off-shoots including Doda, Poonch and Rajouri districts part of Kathua and Udhampur and districts. The climate varies from tropical in the Jammu plains to semi-arctic cold in

Kashmir and Jammu mountainous tracts having temperate climate conditions. The annual rainfall also varies from region to region with 650.5 mm in Srinagar and 1115.9 mm in Jammu. The J&K is geologically constituted of rocks varying from the oldest period of the earth's history to the youngest present day river and lake deposits.

The UT of J&K is rich in art, culture and history and in archaeological and historical sites reflecting a glorious past. While Kashmir is said to have the oldest recorded history in the world. Jammu too finds mention in ancient history.

Jammu and Kashmir was one of the 565 princely States of India on which the British paramountcy lapsed at the stroke of midnight on August 15, 1947. On Independence from the British yoke, the State of Jammu and Kashmir, then ruled by Maharaja Hari Singh, elected to accede to the Union of India by signing an Instrument of Accession. The Instrument of Accession was executed and signed by the ruler of Jammu and Kashmir, Maharaja Hari Singh and the Governor General of India, Lord Mountbatton on October 26/27, 1947.

The Maharaja announced a popular interim government on March 5, 1948 and appointed Sheikh Mohammad Abdullah as the Prime Minister. On June 20, 1949 when Maharaja Hari Singh had to leave the State for reasons of health, he appointed Yuvraj Karan Singh, his son, as Regent through a Proclamation issued on June 20, 1949.

On January 26, 1950, when India became a Republic, Article 370 of the Constitution of India conferred a special status on the State of Jammu and Kashmir.

The Regent, as Head of the State, issued a Proclamation on May 1, 1951 directing the formation of a Constituent Assembly of elected members. The Constituent Assembly after the Delhi Agreement elected the Regent, Yuvraj Karan Singh, as Sadar-i-Riyasat of the State on August 19, 1952. On May, 1954, the President of India issued the Constitution Order 1954-CO 48 dated 14-5-1954 under Article 370 extending the Constitution of India to the State with exceptions and modifications contained in the order.

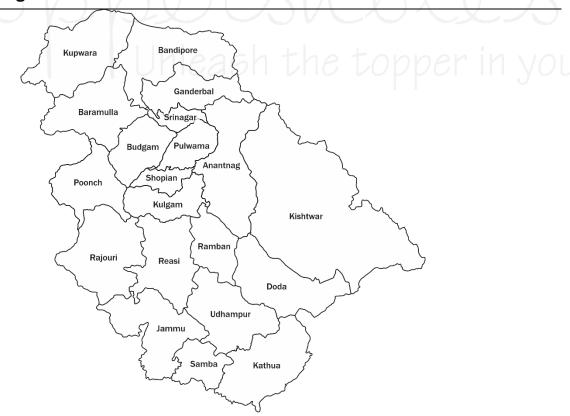
On November 17, 1956, the State Constituent Assembly adopted the Constitution of Jammu and Kashmir declaring the State to be an integral part of the Union of India. While the Constitution was adopted on January 26, 1957, Sections 3 & 4 of the Constitution came into force with immediate effect.

By the 6th amendment to the State Constitution adopted on March 28, 1965, the Sadar-i-Riyasat was re-designated as the Governor and the Prime Minister of the State as the Chief Minister.

The Jammu and Kashmir Reorganisation act 2019 was passed on 9th of August 2019 and the state was reorganised into two Union Territories namely Union Territory of Jammu and Kashmir and Union territory of Ladakh.

Jammu and Kashmir the covers northernmost extremity of India and lies between latitudes 32° 17' to 36° 58' north and longitudes 73° 26' to 80° 26' east. Jammu and Kashmir has a geographical area of 42,241 sq. km comprising 1.285% of the total area of the Indian territory, it occupies a strategic position in India with borders touching Pakistan in the west, Ladakh in the North and East and the States of Punjab and Himachal Pradesh in the south. As per the Census 2011, the it has a total population of 1,22,67,013, comprising of 64,83,906 males and 57,83,107 females. It is divided into 20 Districts, comprising 49 Sub-divisions, 207 Tehsils, 520 Nayabats, 1632 PatwarHalga1. There are 6860 revenue villages in the State.

J&K State having district Boundaries



Jammu and Kashmir basic information

 Union Territory: Jammu and Kashmir (since 31st October 2019)

Total Area: 42,241 sq. km
Latitude: 32° 17' to 36° 58' N
Longitude: 73° 26' to 83° 26' E

 State Boundaries: Himachal Pradesh, Punjab, and Union Territory of Ladakh

 International Boundaries: Pakistan, China, Afghanistan

 High Court: Jammu and Kashmir High Court

• Official Languages: Kashmiri, Dogri, Urdu, Hindi, English

Spoken Languages: Punjabi, Pahari,
 Gojri, Bhaderwahi, Urdu, Kashmiri, Hindi

• Motto: Satyameva Jayate

• Emblem: Lion Capital of Ashoka

 Capitals: Jammu (Winter), Srinagar (Summer)

Administrative Units

• Lok Sabha Constituencies: 5

Rajya Sabha Constituencies: 4

Legislature: Unicameral

Legislative Assembly: 114 members

• Total Districts: 20

Demographic : Jammu and Kashmir

(Census 2011)

Total Population: 1,25,41,302
Male Population: 66,40,662
Female Population: 59,00,640
Urban Population: 34,33,242

Percentage of Urban to Total

Population: 27.38%

Rural Population: 91,08,060

Percentage of Rural to Total

Population: 72.62%

Population Density: 56 persons per square

km

Sex Ratio: 889 females per 1,000 males

Major Rivers of Jammu and Kashmir

River	Origin	
Chenab River	Upper Himalayas	
Ravi River	Himalayas in Kangra District,	
	Himachal Pradesh	
Jhelum River	Verinag Spring, Pir Panjal	
	Range	
Liddar River	Kolahoi Glacier, Sonamarg	
Tawi River	Kailash Kund Glacier	
Brengi River	Sinthan Glacier, Anantnag	
	District, Jammu & Kashmir	
Marusudar	Lahaul Valley	
River		

Major Lakes of Jammu and Kashmir

Lake	Located in/Near
Dal Lake	Srinagar
Gangabal Lake	Mount Harmukh,
	Ganderbal
Manasbal Lake	Ganderbal
Wular Lake	Sapor and Bandipora
Sheshnag Lake	Anantnag
Gadsar Lake	Ganderbal
Krishnasar Lake	Sonamarg
Mansar and	Jammu
Surinsar Lake	
Anchar Lake	Srinagar
Hokersar Lake	Srinagar
Kausar Nag Lake	Kulgam
Nigeen Lake	Srinagar

Famous Wildlife Sanctuaries of Jammu and Kashmir

Wildlife Sanctuary	Location	Area (in sq.	Year (Established)
		km)	
Overa-Aru Wildlife Sanctuary	Anantnag	511 sq. km	1987
Baltal-Thajiwas Wildlife Sanctuary	Ganderbal	210 sq. km	1987
Gulmarg Wildlife Sanctuary	Baramulla	180 sq. km	1987
Hirpora Wildlife Sanctuary	Shopian	110 sq. km	1987
Jasrota Wildlife Sanctuary	Kathua	10 sq. km	1987
Dachigam Wildlife Reserve	Srinagar	141 sq. km	1981
Kishtwar High Altitude National Park	Kishtwar	400 sq. km	1981
Rajparian (Daksum) Wildlife	Anantnag	20 sq. km	1981
Sanctuary			
Ramnagar Rakha Wildlife Sanctuary	Jammu	31.50 sq. km	1981
Surinsar Mansar Sanctuary	Jammu	98 sq. km	1981
Nandini Wildlife Sanctuary	Jammu	20 sq. km	1981
Trikuta Wildlife Sanctuary	Reasi	31.77 sq. km	1981

Famous Universities in Jammu and Kashmir

University	Location	Established
University of Kashmir	Srinagar	1969
University of Jammu	Jammu	1969
Sher-e-Kashmir University of Agricultural Sciences and Technology of Kashmir	Srinagar	1982
Sher-e-Kashmir University of Agricultural Sciences and Technology of Jammu	Jammu Jineash the top	1999
Sher-i-Kashmir Institute of Medical Sciences	Srinagar	1982
Islamic University of Science & Technology	Awantipura	2005
Cluster University of Jammu	Jammu	2016
Cluster University of Srinagar	Srinagar	2016
Shri Mata Vaishno Devi University	Katra	1999
Baba Ghulam Shah Badshah University	Rajouri	2002
Central University of Kashmir	Ganderbal	2009
Central University of Jammu	Jammu	2011

First in Jammu and Kashmir

First	Person/Event	
First Muslim Ruler	Hazrat Sadruddin	
	Shah (Hazrat	
	Rinchan Shah)	
First Muslim	Syed Sharaf-ud-Din	
Missionary	Abdur Rahman	
	(Bulbul Shah)	
First General Election	1957 (Legislative	
	Assembly)	
First Party to Get	Jammu and Kashmir	
Majority in Assembly	National Conference	
Election	(JKNC)	
First Governor	Karan Singh	
First Chief Minister	Ghulam Mohammed	
	Sadiq	
First Female Chief	Mehbooba Mufti	
Minister		
First Speaker in	Ghulam Rasool	
Legislative Assembly	Renzoo	
First Female IPS from	Dr Ruveda Salam	
Jammu and Kashmir	0	
First Kashmiri Writer	Abdur Rehman Rahi	
to Get Jnanpith	1414	
Award		
First Mosque	Khanqah-e-Moula or	
	Shah-i-Hamadan	
Final Manager	Mosque, Srinagar	
First Woman Kashmiri Poetess to	Naseem Shafaie	
Get Sahitya Akademi		
Award		

Nicknames of cities in Jammu and Kashmir:

City	Nickname
Srinagar	City of Lakes
Kashmir	Switzerland of India
Jammu	City of Temples

Kashmir Division:

- 1. Anantnag
- 2. Baramulla
- 3. Budgam
- 4. Srinagar
- 5. Pulwama
- 6. Kupwara
- 7. Bandipora
- 8. Ganderbal
- 9. Kulgam
- 10. Shopian

Jammu Division

- 1. Jammu
- 2. Kathua
- 3. Doda
- 4. Rajouri
- 5. Poonch
- 6. Udhampur
- 7. Kishtwar
- 8. Ramban
- 9. Reasi
- 10. Samba

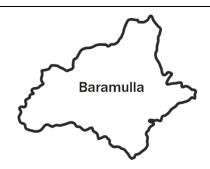
ANANTNAG



Attribute	Details
Area	3,574 sq kms
Population	10,78,692
Literacy Rate	64.32%
Tehsils	12
Villages	395

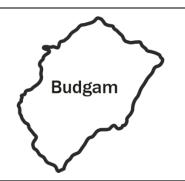
Municipalities	10
Panchayats	335
CD Blocks	16
Education Zones	12
CSCs	585

BARAMULLA



Attribute	Details	
Area	4,243 sq. km	
Population	10.08 lakh	
Tehsils	18	
Subdivisions	5	
Blocks	26	
Gram	402	
Panchayats		
Municipalities	7	
Schools	1,338	
Health	337	
Institutions	l l Unle	
Degree	11	
Colleges		
Universities	2	
Technical	7	
Institutions		

BUDGAM



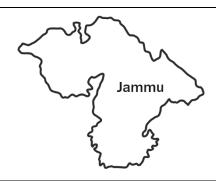
Attribute	Details
Area	1,361 sq km
Population	753,745 (2011 Census)
Literacy Rate	57.98%
Blocks	17
Villages	504
Municipality	6

DODA



Attribute	Details	
Geographical Area	2758.955 Sq Km	
Population (Census	409,936 (Male:	
2011)	213,641, Female:	
	196,295)	
No. of Sub Districts	1	
No. of Sub Divisions	3	
No. of Tehsils	17	
No. of CD Blocks	17 er in voi	
No. of Gram	237	
Panchayats		
No. of Villages	400	
No. of Municipalities	3	
Sex Ratio	919	
Rural Population	3.77 Lakh	
Urban Population	0.32 Lakh	
ST Population	0.39 Lakh	
SC Population	0.53 Lakh	
Forest Area	1456.09 Sq Km	
Cultivable Area	28915 Hect	
Literacy Rate	64.68%	

JAMMU



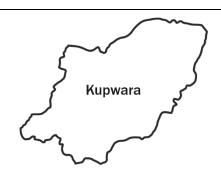
Category	Details
Area	2,342 sq km
Population	15,29,958 (2011)
Population	596 persons per sq km
Density	
Languages	Dogri, Hindi, Urdu, Punjabi,
Spoken	Kashmiri
Villages	859
Tehsil	21
Towns	13
Panchayats	201
Blocks	20
Forests	702.66 sq km
Literacy Rate	83.98%
Historical	Bahu Fort, Mubarak Mandi
Places	Complex, Rani Charak
	Mahal, Amar Mahal
	Museum, Ziarat Baba
	Buddan Shah, Ziarat Baba
	Roshan Shah Wali, Ziarat
	Peer Mitha, Paanch Peer,
	Dargah Garib Shah, Peer
	Khoh, Aap Shambhu
	Temple, Ranbireshwar
	Temple, Panchbakhter
	Temple, Gurudwara Sh.
	Guru Nanak Devji, Samadhi
	Maharani Chand Kour
Tourist Places	Jhajjar Kotli, Bagh-e-Bahu,
	Jhiri, Surinsar and Mansar
	Lakes

KATHUA



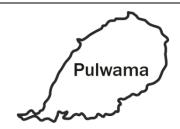
Attribute	Details
Area	2,502 sq km
District	Kathua
Headquarters	
Population	6,16,435 (2011)
Population	246 persons per sq km
Density	
Literacy Rate	73.10% (2011)
Panchayats	257
Forests	1,331.32 sq km
Principal Crop	Wheat, Rice, Maize
Villages	512
Languages	Dogri, Punjabi, Kashmiri,
	and Gojari
Historical	Jasrota, Billawar,
Places	Mankote, Lakhanpur,
	Bhadu, Tirikote
Tourist Places	Basholi, Sarthal, Bani,
	Billwar, Ujh, Banjal,
	Sukarala Mata, Peer Fazal
	Shah, Dhar Mahanpur, and
	Banjal
Tehsils	11

KUPWARA



Category	Details
Area	2,379 sq km
District	Kupwara
Headquarters	
Population	8,70,354 (2011)
Population	368 persons per sq km
Density	
Literacy Rate	64.50%
Language	Kashmiri, Urdu, and
	Gojari
Villages	367
Tehsil	16
Panchayats	356
Blocks	24
Forests	1,534.52 sq km
Historical Places	Muqam-e-Shahwali -
	Mazar-e-Sharief of
	Zatashah, Ziarat-i-Baba
	Abdullah Gazi, Shrine of
	Prakash Akhoon, Kheer
	Bhawani Asthapan
Tourist Places	Famous Springs, Kajinag
05	(Located at Kajang
	Mountain), Trehgam Nag
	(Trehgam Town),
	Ghazinag (Ghazrial
	Kralapora), Zatishah Nag
	(Drugmulla), Caves of
	Raja Ram, Asmala Slope,
	Tumar Pass, Farktan, Jar
	Pass, Harwan Pass

PULWAMA



Category	Details
Area	1,090 sq km

District	Pulwama
Headquarters	
Population	5,60,440 (2011)
Population	516 persons per sq km
Density	
Literacy Rate	63.50%
Blocks	12
Forests	896 sq km
Panchayats	186
Road Length	810 kms
Villages	327
Tehsil	12
Town Area	6
Committees	
Historical Places	The Avantishwar Temple,
	The Payer Temple, Asar
	Sharief Pintoora, The
	Shrine of Shah Hamdan,
	Jama Masjid Shopian

POONCH



Category	Details
Area	1,674 sq km
District	Poonch
Headquarters	
Population	4,76,835 (2011)
Population	285 persons per sq km
Density	
Literacy Rate	66.74%
Principal	Maize, Paddy, and Wheat
Crop	
Languages	Dogri, Gojri, Urdu, and
	Poonchi

_	_
Villages	178
Tehsil	6
Panchayats	228
Blocks	11
Historical	Ziarat Sain, Amarnath,
Places	Ramkund, Ziarat Chhotay
	Sahib
Tourist	Beautiful spots on the
Places	foothill mountain range,
	including Noori Cha, Loran,
	Behramgata, Girgen,
	Poonch, and Shna Ghati,
	etc.

UDHAMPUR



Category	Details
Area	2,380 sq km
District	Udhampur
Headquarters	
Population	5,57,689 (2011)
Population	211 persons per sq km
Density	
Literacy Rate	68.49%
Principal	Maize
Crop	
Languages	Gojri, Dogri, Hindi, Urdu,
	and Kashmiri
Villages	357 (353 inhabited , 4 un-
	inhabited)
Tehsil	8
Panchayats	236
Blocks	17
Towns	6

Forests	1042.06 Sq.Kms
Historical	Krimchi Temples, Sheesh
Places	Mahal, Ramnagar Fort,
	Ghora Gali
Tourist	Mantali, Latti, Sansar, and
Places	Naka Seoj

RAJOURI



Category	Details
Area	2,630 sq km
District	Rajouri
Headquarters	
Population	6,42,415 (2011)
Population	244 persons per sq km
Density	-6 \ \ A
Literacy Rate	68.17%
Blocks	19
Languages	Gojri, Pahari, Dogri
Tehsil	13
Historical	Thanamandi, Dhandidhar
Places	Fort, Usman Memorial,
	Balidan Bhawan, War
	Memorial, Hall of Fame
Tourist	Nao Gazi Ziarat, Mangla
Places	Goddess, Shahdara Sharif,
	Gum Sar, Chandan Sar,
	Samot Sar, and Chingus

SRINAGAR



Category	Details
Area	1,183 sq km
District	Srinagar
Headquarters	
Population	12,36,829 (2011)
Population	613 persons per sq km
Density	
Literacy Rate	69.40%
Panchayats	21
Blocks	4
Tehsil	7
Towns	13
Languages	Kashmiri, Urdu, Dogri, and
	Hindi
Universities	2

KISHTWAR



Category	Details
Area	7,737 sq km
District	Kishtwar
Headquarters	
Population	2,30,636 (2011)
Population	140 persons per sq km
Density	
Literacy Rate	56.20%
Panchayats	136
Tehsil	11
Blocks	13

Historical	Known	as	the	Land	of
Places	Sapphire	e and	d Saffr	on	
Tourist	Dul-Has	ti Po	wer P	roject	
Places					

REASI



Category	Details
Area	1,719 sq km
District	Reasi
Headquarters	
Population	3,14,667 (2011)
Population	183 persons per sq km
Density	
Literacy Rate	58.20%
Panchayats	147
Blocks	12
Tourist	Bhimgarh Fort (Reasi Fort),
Places	Salal Hydro Electric Project,
	Shri Mata Vaishno Devi
5h the	Shrine

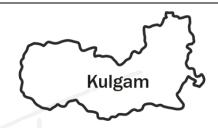
BANDIPORA



Category	Details
Area	345 sq km
District	Bandipora
Headquarters	
Population	392,232 (2011)

Population	1,137 persons per sq km	
Density		
Literacy Rate	57.32%	
Panchayats	151	
Patwar	35	
Halqas		
Tehsil	7	
Blocks	12	
Historical	Known as "Gateway of	
Places	Gilgit" and Astone; also	
	called the 'Port of Wullar'	
Tourist	Wular Lake	
Places		

KULGAM



Category	Details
Area	1,067 sq km
District	Kulgam
Headquarters	
Population	424,483 (2011)
Population	929 persons per sq km
Density	
Literacy Rate	59.20%
Panchayats	159
Patwar	57
Halqas	
Tehsil	7
Blocks	11
Tourist	Shrine of Hazrat Mir Syed
Places	Hussain, Ahrabal Water;
	Kulgam is considered the
	'Rice-Bowl' of Kashmir

RAMBAN



Category	Details
Area	1,346 sq km
District	Ramban
Headquarters	
Population	283,713 (2011)
Population	213 persons per sq km
Density	
Literacy Rate	54.27%
Tehsil	8
Blocks	11
Patwar	25
Halqas	
Panchayats	124

SAMBA



Category	Details
Area	910 sq km
District Headquarters	Samba
Population	316,046 (2011)
Population Density	319 persons per
	sq km
Literacy Rate	81.40%

Tehsil	7
Blocks	8
Panchayats	101

GANDERBAL



Category	Details
Area	1045 sq km
District	Ganderbal
Headquarters	
Population	297,446 (2011)
Population	1153 persons per sq km
Density	
Literacy Rate	58.00%
Tehsil	6
Blocks	7
Panchayats	126
Tourist	Sonamarg, Manasbal Lake,
Places	Qamar Sahib, Tulmulla
	Shrines

SHOPIAN



Category	Details
Area	612.87 sq.km
District	Shopian
Headquarters	
Population	2.68 lacs
Population	853 persons per sq km
Density	
Literacy Rate	62.49%
Tehsil	7
Blocks	9
Panchayats	98

Basic information about Ladakh:

- Declared as Union Territory: 31st October, 2019
- Total Districts: 2 (Leh and Kargil)
- Total Geographical Area: 59,146 sq km
- Latitude: 32° 19′ to 37° 05′ N
 Longitude: 72° 31′ to 80° 20′ E
- State Boundaries: Himachal Pradesh and UT of Jammu and Kashmir
- International Boundaries: China, Afghanistan, and Pakistan
- High Court: Jammu and Kashmir High Court
- Official Language: Hindi and English
- Spoken Languages: Ladakhi, Balti, and Purgi
- First King: Sengge Namgyal
- India's First Carbon Neutral Region: Leh,
 Kargil in Ladakh region
- Emblem: Lion Capital of Ashoka
- Motto: Satyameva Jayate (Truth alone triumphs)

Administrative Units:

- Lok Sabha Constituency: 1
- Rajya Sabha Constituency: None

Demography:

- Total Population: 2,74,289
- Population Density: 4.6 persons per square km

Leh District:

- Population: 1,33,487
- Population Density: 3 persons per square km
- Literacy Rate: 77.2%
- Sex Ratio: 690 females per 1,000 males

Kargil District:

- Population: 1,40,802
- Population Density: 10 persons per square km
- Literacy Rate: 71.34%
- Sex Ratio: 810 females per 1,000 males

University in Ladakh:

- University: University of Ladakh
- Established: 16th December, 2018
- Foundation: Established by the University of Ladakh Act, 2018
- **Type**: Cluster university
- Comprises: Degree colleges from Leh, Kargil, Nubra Valley, Zanskar, Drass, and Khalatse

Major Rivers of Ladakh

River	Origin
Indus River	Kailash Range
Kishanganga	Krishna Sagar Lake,
(Neelum) River	Sonamarg
Nubra River	Siachen Glacier
Suru River	Panzella Glacier, Kargil
Drass River	Machoi Glacier, Ladakh
Shyok River	Rimo Glacier
Doda River	Drang Drung Glacier

Major Lakes of Ladakh:

Name	Location	
Pangong Lake	Leh	
Tso Moriri Lake	Changthang Ladakh	Plateau,

Famous National Parks/Wildlife Sanctuaries in Ladakh:

Name	Location	Area	Year
Karakoram (Nubra Yok) Wildlife Sanctuary	Leh	5,000 sq km	1987
Changthang Wildlife Sanctuary	Leh	134 sq km	1987
Hemis National Park	Eastern Ladakh	4,400 sq km	1981

LEH



Category	Details
Area	45,110 sq km
District	Leh
Headquarters	
Population	133,487 (2011)
Population	3 persons per sq km
Density	
Villages	113
Tehsil	8
C.D. Blocks	16
Literacy Rate	77.19%
Historical	Hemis, Alchi, Spituk,
Places	Phyang, Shey, Thikse, Jama
5h the	Masjid, Leh Palace

KARGIL



Category	Details
Area	14,036 sq km
District	Kargil
Headquarters	
Population	140,802 (2011)
Population	10 persons per sq km
Density	

Villages	130
Tehsil	7
Panchayats	95
Blocks	9
Literacy Rate	71.30%

